

SITE DEVELOPMENT DRAWINGS FOR: PROPOSED SPORTS AUTHORITY & BJs WHOLE SALE EXPANSION AT OAKWOOD PLAZA


FOR KIMCO REALTY CITY OF HOLLYWOOD

BROWARD COUNTY, FL

VICINITY \ AERIAL MAP







LOCATION MAP

Yugnee Park Sherida Sheridan St

PREPARED BY



RADICE III 1000 CORPORATE DRIVE, SUITE 250 FT. LAUDERDALE, FL. 33334

PH: (954) 202-7000 FX: (954) 202-7070 www.BohlerEngineering.com

SHEET INDEX

GEPLANS BY BOHLER ENGINEERING:	
COVER SHEET	C-1
TOPOGRPAHIC SURVEY (KEITH AND SCHNARS, P.A.)	1 OF 1
GENERAL NOTES	C-2
DEMOLITION PLAN	C=3
PAVING, GRADING & DRAINAGE PLAN	C-4
PAVING, GRADING & DRAINAGE DETAILS	C-5
WATER, SEWER & UTILITIES PLAN	C-6
WATER & SEWER DETAILS	C-7
LANDSCAPE DEMOLITION PLAN SPORTS AUTHORITY	LD-1
LANDSCAPE DEMOLITION PLAN NOTES AND DETAILS	LD-2
LANDSCAPE PLANTING PLAN SPORTS AUTHORITY	LP-1
LANDSCAPE PLANTING PLAN SHERIDAN AND 26TH	LP-2
PLANT LISTS, DETAILS AND CODE CHART	LP-3
GENERAL PLANTING NOTES	LP-4

LEGAL DESCRIPTION:

NORTION OF PARCEL "A", "THE AQUA PARK", ACCORDING TO THE PLAT THEREOF, AS RECORDED IN PLAT BOOK 109, PAGE 8, OF THE PUBLIC RECORDS OF BROWARD COUNTY, FLORIDA, BEING MORE PARTICULARLY DESCRIBED AS FOLLOWS.

EGIN FROM THE NORTHERLY MOST NORTHEAST CORNER OF PARCEL "A", OF THE PLAT OF "THE AQUA PARK", ACCORDING TO THE PLAT THEREOF, AS RECORDED IN PLAT BOOK 109, PAGE 8, OF THE PUBLIC RECORDS OF BROWARD COUNTY, FLORIDA, ALSO BEING A POINT ON THE SOUTH RIGHT OF WAY LINE OF STIRLING ROAD, SAID POINT BEING 53 00 FEFT SOUTH OF THE NORTHEAST CORNER OF THE NORTHWEST QUARTER OF SECTION 4 OWNSHIP 51 SOUTH RANGE 42 FAST BROWARD COUNTY FLORIDA

ROM SAID POINT OF BEGINNING; THENCE, SOUTH 01° 49' 08" EAST, ALONG THE EAST LINE OF SAID PARCEL "A", FOR 582.00 FEET; THENCE, SOUTH 95, ALSO BEING THE WEST LINE OF THE AFOREMENTIONED PARCEL "A"

HENCE THE FOLLOWING THREE (3) COURSES ALONG THE WEST BOUNDARY OF SAID PARCEL "A" AND THE FAST RIGHT OF WAY LINE OF NTERSTATE 95: (1) NORTH 06° 21' 23" EAST. FOR 82.12 FEET: (2) NORTH 16° 33' 25" EAST. FOR 76.66 FEET: (3) NORTH 10° 46' 21" EAST. FOR 140.91 EET; THENCE THE FOLLOWING THREE (3) COURSES ALONG THE NORTHERLY BOUNDARY OF THE AFORESAID PARCEL "A"; (1) NORTH 87° 35' 11" AST. FOR 451.20 FEET: (2) NORTH 02° 25' 03" WEST FOR 189.79 FEET TO A POINT ON THE SOUTH RIGHT OF WAY OF THE AFOREMENTIONED TIRLING ROAD; (3) NORTH 87° 35' 01" EAST, ALONG SAID SOUTH RIGHT OF WAY, FOR 190.08 FEET TO THE POINT OF BEGINNING;

AID LANDS LYING IN THE CITY OF HOLLYWOOD, BROWARD COUNTY, FLORIDA. CONTAINING 270,157.53 SQUARE FEET, OR 6.20 ACRES MORE OR

REVISIONS: REV: DATE: COMMENT: BY:			
DATE:	COMMENT:	BY:	
•			
-	-		
•			
	-		
•		-	
		-	
	:		
	-		
		DATE: COMMENT:	

PROPOSED SPORTS AUTHORITY & BJs EXPANSION OAKWOOD PLAZA

> KIMCO REALTY CORP.

CITY OF HOLLYWOOD BROWARD COUNTY, FLORIDA



1000 CORPORATE DRIVE, SUITE 250 FORT LAUDERDALE. FL 33334 PH: (954) 202-7000 FX: (954) 202-7070

www.BohlerEngineering.com

PROFESSIONAL ENGINEER May 10, 2011

FLORIDA LICENSE No. 58629 FLORIDA BUSINESS CERT. OF AUTH. No. 27528

COVER SHEET